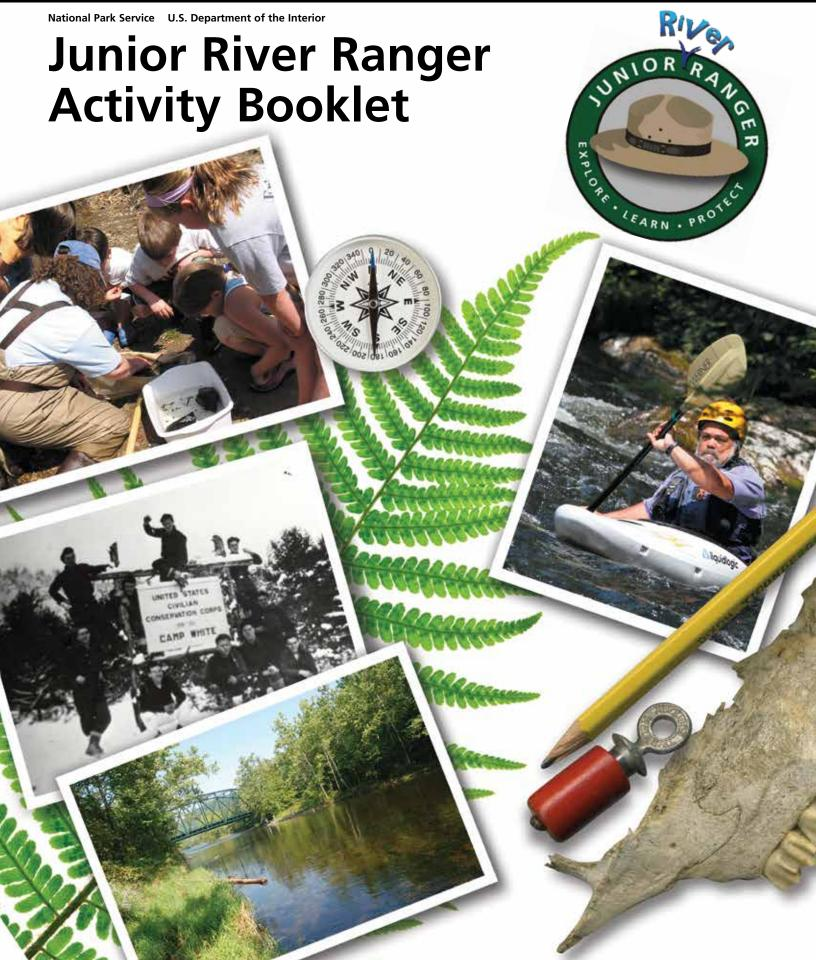
Upper Farmington Wild and Scenic River





Welcome to the Farmington River!



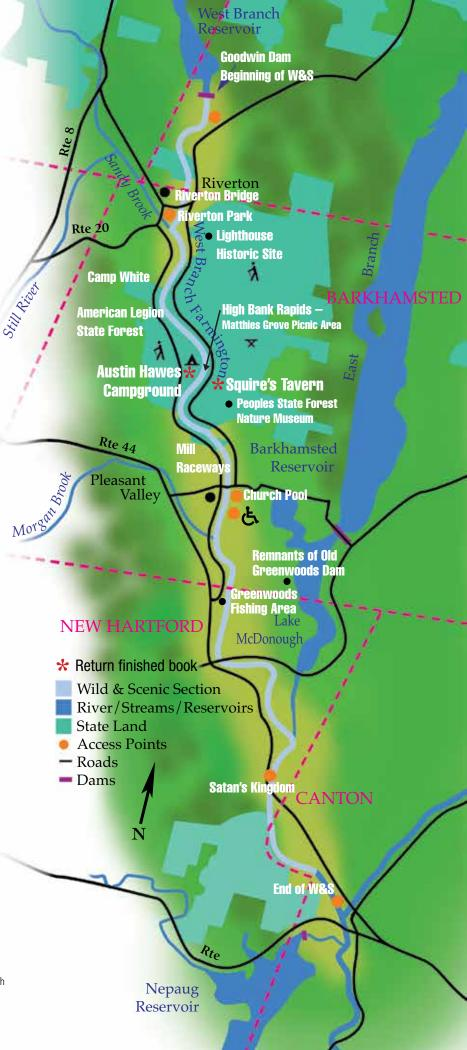
In 1994, the upper 14 miles of the Farmington River were designated as Wild and Scenic. It was

designated, or given this name, because it is free-flowing and has excellent bird and fish habitat, many recreational opportunities and interesting historical sites. Because this river flows through public and private lands it is considered a Partnership River. This means that the river is taken care of by a group of people and representatives as partners. It is called the Farmington **River Coordinating Committee** (FRCC). The FRCC brings people together to protect the river. It's great that you're going to become a Junior River Ranger and learn how to help protect the river, too.

This map shows approximate locations of where activities can take place.



Front Cover Photo Credits: FRWA, Duncan Somerville, Barkhamsted Historical Society, and Richard English



Become a Junior River Ranger!

We're happy to see you visiting this beautiful river—and beginning the exciting adventure of becoming a **Junior River Ranger**.

To become a Junior River Ranger complete the number of activities in this booklet that equal your age. If you can do all of the activities that's great!

I am _____ years old and I will do _____activities.

Once you have **completed** your activities, **go** to the Austin Hawes campground office, Peoples State Forest Nature Museum (formerly called Stone Museum), or **call** 860–379–0282 to set up a time to **bring** the booklet to Squire's tavern. A River Steward will check your book and **reward** you with a certificate and **Official Junior River Ranger badge**.


Your adventure doesn't end here! When you finish this book, explore more National Parks and Rivers at www.nps.gov/learn/juniorranger. Check out becoming a

WebRanger at www.nps.gov/webrangers.

Now, let's start our journey along the 14 miles...



This book belongs to:



Activity 1: Wild and Scenic Special Resources

Are you wondering why a Wild and Scenic river is different from other rivers? During the early 1900's while our nation grew, many of our rivers became damaged by pollution, dams, and development. A lot of people became concerned. In 1968, a new law called the National Wild and Scenic Rivers Act was made by the U.S. Congress to protect free-flowing rivers that have special resources—like the Farmington's

free-flowing water, fish and wildlife habitat, recreational activities, and history.

Rivers that are protected under this Act are called Wild and Scenic Rivers. The Wild and Scenic Rivers Act now protects over 200 special rivers across the United States!

As you travel around the river **look** for these special resources that make the upper Farmington River wild and scenic.

Put a check mark next to any of the ones you see:

☐ Free-flowing water

☐ **Birds**—Bald eagles, Great Blue Heron, Mergansers

☐ **Fish**—Trout, Atlantic salmon

☐ **Historic sites**—Riverton Village, the Lighthouse

Historic Site, Camp White, Squire's Tavern, the Peoples State

Forest Nature Museum (formerly Stone Museum)

☐ **Recreation**—people in canoes, tubes, or kayaks, people fishing, people swimming



Activity 2: Safety On and Along the River

While having fun on the river:

Life jackets save lives by keeping your head above water... (also known as PFDs) always **wear** one if you are boating or tubing on the river.

Consideration... **be aware** of and respectful to others enjoying the river. Use "river etiquette."

On the river's edge:

Poison Ivy... is commonly found around the river—try to **avoid it**. Its oils can give you a rash. "Leaves of three—let it be."

Ticks... are a mighty little pest that can cause rashes and Lyme disease.

Stay on paths and always **check** for ticks after being outdoors.

Trash and Litter:

Carry out what you carry in. Leave glass containers at home—they can break and cause injuries to people and animals in the river.



Poison Ivy

Life Jacket

Activity 3: Help Us Finish A Story...

Below is a story about two children who were going out to the river for a trip with their family. Fill in the blanks with these safety-related words.

Adult Supervision Protective First-aid-kit

Water Etiquette Life-jackets

Follow David and Carrie's River Adventure

David and Carrie were twins that were packing	for a trip to the Farmington River with their family.
They packed up bags with clothes and food, an	d made sure to pack a
(three words), just i	n case anyone got hurt. Their dad tied their canoe on
top of the car, and packed four	for each person in the family to wear
while on the canoe ride. When they got to the c	ampsite, their parents reminded them to let one of
them know where they were going, and when the	hey should be back. They also reminded them not to go
swimming or tubing without	(two words).
They had lots of fun playing in and around the	river, and made sure to stay safe. When they went
on a hike with their parents they remembered t	o bring extraso that they didn't get
dehydrated. It was a hot day, and Carrie wanted	to wear sandals on their walk, but her mom said it's
always best to wear	_ (one word) shoes, so that you don't get injured.
When David and Carrie took their canoe trip w	vith their mom and dad, they saw many things in and
around the river. They saw fish swimming, bird	s flying, animals looking for food along the shore, and
other people using the river. Their dad made su	re to steer clear of the other people, because this is
part of river	, which is another word for manners.
On their drive home David and Carrie were tall	king with their parents about their trip. "Did you both
have fun on this trip?" Mom asked.	
"Yes!" They both said.	
· ·	iver and had a great time," Dad said. "So are we!"
said David and Carrie.	

Activity 4: Exploring Rivers


Rivers are fun to explore and enjoy. They are valuable because they carry water and nutrients to areas all across the earth. They play an important role in the food web.

They also provide homes for all kinds of fish, wildlife and plants. Rivers supply water for drinking, water for our farmers' crops, and waterways for boats.


Rivers also play an important role in our country's history. Famous explorers like Lewis and Clark used rivers as waterways to navigate from the central plains to the Pacific Ocean starting in 1804. Here on the Farmington River, in the olden days,

people explored the river and found it useful for power to help make things in mills like furniture, brooms, and iron products and tools.

The River's Food Web



Broom Mill, Pleasant Valley



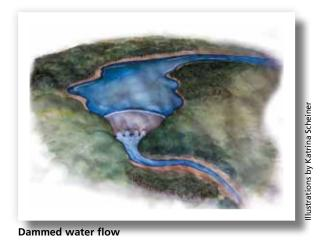
Activity 5: Investigating Free Flow of the River

Free-flowing means the river's water moves naturally. The river's water is not held behind a dam, is not diverted and caused to flow in a different direction or place, or changed in a way that spoils the river's special features.

Look at the water behind the Goodwin Dam in the reservoir and notice that the water is not flowing like a river. Then **look** below the dam at Riverton Bridge—after the water leaves the dam it is again free-flowing all the way down to Canton 14 miles downstream.

Here is an example of a river that is free-flowing versus a river that is not free flowing.





Do you think fish can pass by the dam?

Think about how some fish migrate, or travel upstream, to lay their eggs. They need to be able to move up and down stream to live. These fish are often food for birds, wild animals, and humans all along the river.

Why do you think it is important to keep some rivers free-flowing instead of dammed?

Activity 6: Mill Raceways and River Power


Rivers have been great resources for thousands of years. They can be used for transportation, drinking water, water for crops and livestock, and can be used to power a mill by turning its water wheel.

Before steam engines and electric motors were used, many people used the river to power their mills and factories. They even harvested ice from the river to keep their food cold.



There were many different types of mills and factories on the Farmington River. These included furniture factories, iron forges, sawmills, gristmills (for grinding grain), and textile mills.

Match the name of the mill or factory to the picture of the product that the mill or factory would make by **drawing an arrow**.



Activity 7: Visit Historic Sites

Look at the map on the inside cover of this booklet to find the approximate locations for the Lighthouse Site, Camp White, Squire's Tavern, and the Peoples State Forest Nature Museum.

The Farmington River is famous for its rich history. A long time ago the Farmington River ran through lands where Native Americans lived and hunted. The river was also used by English settlers for power to run mills. In the 1930s,

members of the Civilian Conservation Corps (CCC) came to the Farmington River area and built bridges, Camp White, and the Nature Museum.



Museum, Pleasant Valley

Use the information available at the sites and your own ideas to answer the following questions.

What was the Lighthouse Site used for?

Who lived in Squire's Tavern?



Squire's Tavern, Pleasant Valley

Why is it so important to preserve rivers and the sites around them that have lots of history?



Activity 8: A Recreational River

The Farmington River is called a recreational river because it provides many easy ways to get into the river and enjoy it. It is also close to buildings, roads, and people. It is also widely known for its trout fishing and for tubing in Satan's Kingdom.

The next activity has to do with recreation on the Farmington River, and about all the

interesting things you can do while you're visiting and completing your booklet.

Unscramble the words below, and place them in the puzzle to show a list of activities on the Farmington River.

Here's a bonus activity for you and your family to do.

When you're out here visiting and exploring, take some pictures of you doing your favorite activities on and around the river. You can do lots of things with these pictures like make a scrapbook, create a story, or hang them on your wall as a reminder of how much fun it is to get outside and play.

F_{-----}
_ A
R
M
_ I
N
G
T_{L}
O
- $ -$

pimangc	ihifnsg
rtou	ngwiro
gnaykaki	cenipi
smnwiigm	kiihgn
inikbg	tainflgo

Activity 9: Up Close to the River—High Bank Rapids

At Matthies Grove Picnic Area, walk down to the river's edge and pick a good place to just sit and watch the river.

Get as comfortable as you can, but don't forget to **bring** your booklet and a pencil. For about 10 minutes just sit and watch the river. Listen for all the different sounds that are around the river.



Pick up some rocks and flip them over, what do you see?

Sit on the river bank, close your eyes and listen. What do you hear?

Now, describe what you experienced. Write a poem or a story, or draw a picture of what you have seen and heard.



Activity 10: Fishing at Church Pool

One of the most popular spots for anglers to fish is the Church Pool in Pleasant Valley right by the metal arched bridge. Do you see many people fishing there today?

Now it's time for you to fish for some words. This pool has a bunch of words that have to do with fishing, plus it has a few different types of fish that are in the Farmington. Church Pool, Pleasant Valley



See if you can find some fish or really go fishing when you are done.

What is your favorite kind of fish that lives in the Farmington River?

Remember, **look up, down, diagonally, and backwards** for the words. They're hiding in some pretty cool places.

Atlantic salmon	L	В	Р	L	U	R	Ε	S	K	Τ	U	0	Ε	R	N	Н
Brook trout	В	A	A	0	R	V	S	R	Ε	D	A	W	${ m T}$	E	0	Ε
Catch	F	\mathbf{L}	Р	Y	R	Z	A	V	N	I	${ m T}$	В	${ m T}$	Z	M	0
Catfish	В	Η	U	P	\mathbb{W}	G	Χ	\mathcal{M}	С	\mathbf{T}	С	R	R	N	L	Χ
Cold water	M	0	${ m T}$	${ m T}$	0	В	Y	K	С	0	R	0	В	S	A	S
	Μ	С	В	${ m L}$	Χ	Y	\mathbf{F}	U	В	0	\mathbf{F}	0	Μ	Μ	S	F
Eggs	Р	Р	В	I	0	N	R	M	G	J	$_{ m L}$	K	E	K	С	I
Fishing pole	K	0	M	F	S	U	E	Η	A	В	Y	${ m T}$	S	Q	I	S
Fly fishing	M	E	0	E	M	M	${ m T}$	S	В	N	F	R	G	R	${f T}$	Η
Life vest	Y	Χ	Р	V	Р	U	А	I	Х	Χ	I	0	G	J	Ν	I
Lures	0	U	M	E	M	S	\mathcal{M}	F	${ m T}$	Y	S	U	\mathbf{E}	Ν	A	N
	Χ	M	С	S	В	S	D	${ m T}$	N	D	Η	${ m T}$	Р	Η	L	G
Mussel	\mathbf{F}	A	Р	${ m T}$	\mathbf{F}	\mathbf{E}	$_{ m L}$	A	0	Z	I	M	${ m T}$	С	${ m T}$	Р
Net	${ m T}$	${ m T}$	${ m T}$	В	D	L	0	С	F	Χ	N	Y	\mathbf{W}	${ m T}$	A	0
Release	Y	P	X	F	D	0	С	V	Q	I	G	${ m T}$	J	A	Z	$_{ m L}$
Rocky bottom	V	0	Р	Ε	S	A	Ε	L	Ε	R	Ι	Q	D	С	F	Ε

Activity 11: Greenwoods Fishing Area

Every park, river, lake, and forest is affected by humans and nature each day. In order to do your part in protecting these areas it is best to "take only pictures, and leave only footprints."

Try to think of the river and how many people use it every day. Now imagine a few of the scenarios below and describe what would happen if these scenarios were true.

If each river visitor took 1 rock from the river... multiply that 1 rock by 1 thousand visitors...





If each river visitor picked a plant or flower ...multiply that 1 flower by 1 thousand visitors...





If each river visitor used a path other than the marked path...

multiply that 1 new path by 1 thousand visitors...





If each river visitor took home a few fish they caught...multiply them by 1 thousand visitors...





Activity 12: Remnants of Greenwoods dam

If you were living in the olden days, how	would you use the river?
Write or draw about it here.	The Old Greenwoods Dam, New Hartford
Now, think about how your use of the rivingsh or animals be affected? Would the riving be changed?	
Write about what might happen here:	

Activity 13: Satan's Kingdom

The river is full of all different kinds of people and animals that use the river for play and survival. It is best to try to get along with the others using the river and practice good manners. This is called using river etiquette.

Can you find your way through the maze without disturbing the other users?



Activity 14: Becoming a River Steward

Part of being a Junior River Ranger means being a good	river steward, but what
does a good river steward do?	
River Stewards help protect rivers—especially Wild and Scen	ic rivers. They work
with local people to keep rivers clean and free flowing. They	also help protect unique
features and resources along a river.	
So what can you do?	
Here are some ideas:	
 Pick up trash with a friend or organize a trash clean up da Learn about five plants or animals that live near your local 	•
• Get your school involved in a river appreciation day.	TIVEI.
• Try to conserve the amount of water you and your family u	ise at
home.	
• Keep a log of how many different types of wildlife you see around your river.	
• Share what you've learned and what you've experienced	
with your friends, family, and teachers.	River Clean up volunteers
Why do YOU think it's important to protect rivers?	River Clean up volunteers

Congratulations!

You've just completed your Junior River Rangers activity booklet for the Farmington
Wild and Scenic River.
What were some of your favorite places on the river?
What was your favorite animal or bird to see?

Now, bring your booklet to the Austin Hawes
Campground office, Peoples State Forest Nature Museum,
or call 860-379-0282 to set up a time to come to Squire's
Tavern (or make a copy of your booklet and send it to
our mailing address is P.O. Box 395, Pleasant Valley, CT
o6063—please enclose a self-addressed stamped envelope)
and a River Steward will check your book and award you
with a Farmington Wild and Scenic River—Junior River
Ranger certificate and badge!

Thanks for spending time to enjoy and learn about protecting the Farmington Wild and Scenic River!



River Stewards

This booklet is published in fond memory of two of the Farmington River's best river stewards ever!



Pat Keener

Pat Keener was a teacher by training and a team builder by nature. She was a "Pied Piper" and brought in many volunteers to help protect the Farmington River. Pat lived right beside the river in Pine Meadow and enjoyed sharing her love for it. She was the leader of FRCC for many years.



Walt Landgraf

Walt was the go-to person for learning about the Farmington River and its surroundings. In his work life, he taught biology at Regional 7 High School in Winsted. In everyday life, Walt was a teacher of the cultural and natural history around us. He was an inspiration to all who knew him to learn more and work hard to get things done.





With your help, the upper Farmington River will be protected forever.



Upper Farmington Wild and Scenic River Farmington River Coordinating Committee 100 East River Road PO Box 395 Pleasant Valley, CT 06063 (860) 379-0282 www.farmingtonriver.org